

EMBASSY OF THE STATE OF ERITREA TOKYO

Japan Africa Infrastructure Development Association (JAIDA) Seminar Overview of Eritrea 18th November 2021 17:00 – 18:10 (JST)

Tokyo 18th Nov, 2021: H.E. Mr. ESTIFANOS Afeworki Haile Ambassador of the State of Eritrea participated in Japan Africa Infrastructure Development Association (JAIDA) Seminar organized by the Ministry of Land, Infrastructure, Transport and Tourism (MLIT) to brief the public and mobilize the private sector of Japan investment to participate on the infrastructure demand of Eritrea.

Ambassador ESTIFANOS underlined in this meeting that Eritrea is committed to fostering free trade by encouraging all types of private investment and promotion of export led growth. He also assured the participants that private capital, both local and foreign, are encouraged to participate in all sectors of the economy especial in minerals, hydrocarbon, agriculture, manufacturing, infrastructure, tourism, transportation, economic free zones and other services.

Please find attached the program and presentation made by Ambassador ESTIFANOS on this important continued dialogue by African countries with Japan before TICAD8 Summit which is planned to be held in Tunis in 2022.

Egypt and Cameroon also participated in the Seminar of today.

Embassy of the State of Eritrea to Japan TOKYO



JAIDA Infrastructure Seminer ~Overview of Cameroon • Egypt • Eritrea~

18th Nov, 2021 17:00-18:10(JST)

1. Opening Remarks

Mr. MASUDA Kei, Counsellor for Global Strategies, MLIT

2. Presentations

- Infrastructure demand in the state of Eritrea by H.E Mr. ESTIFANOS Afeworki Haile, Ambassador of the state of Eritrea and Dean of the ADC.
 (20 minutes including Q&A)
- Infrastructure demand in the Arab Republic of Egypt by Ministry of Housing,
 Utilities and Urban communities (MHUUC)
 (20 minutes including Q&A)
- Infrastructure demand in the Republic of Cameroon by Ms. BEKOLO Viviane, First Counsellor, Embassy of the Republic of Cameroon in Japan (20 minutes including Q&A)

3. Closing

Can Japan Participate In Quality Infrsatructure Development of Eritrea (Through ODA, Loan, Equity or Shares)

Presenation by Ambassador of the State Eritrea to Japan

H.E. Mr. Estifanos Afeworki

Japan-Africa Infrastructure Development Association (JAIDA)

Webinar

18 November 2021

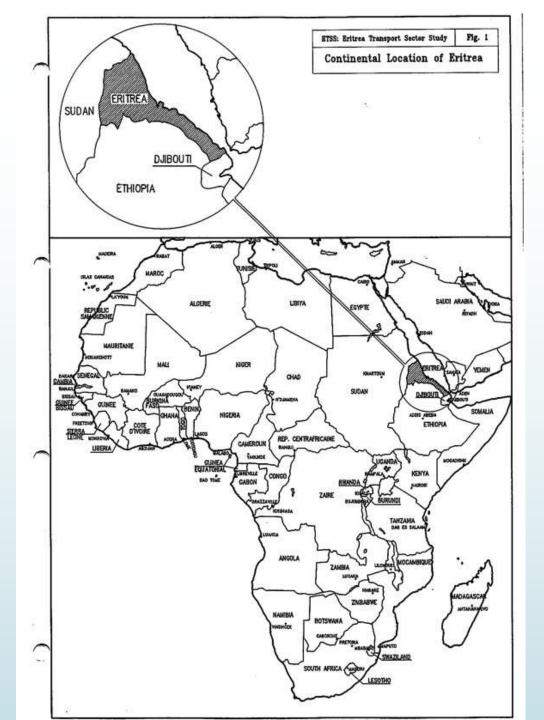


Content

- Location of Eritrea in Africa
- Background
- Objectives
- National Economy
- Regional Context
- Potential Red Sea Port Influence
- Regional Routes
- National Strategic Framework
- Transport Institutions
- Eritrea's strategic advantages
- Conclusion

Continental Location of Eritrea





Background

- Infrastructure and related services:
- contributes to more than 10% GDP
- are the higest consumer of energy
- contributes to more than 30% of emplyment
- transport is widely based on road network
- level of motorizations is relatively high compared to neigbouring country Ethiopia
- 10 Years Energy Development Program of Eritrea (Estimate 1 billion USD)
- Japan made Master Plan Study of Assab and Massawa Port in 1974
- Nippon Minining made a major mining investment venture in Eritrea in 1970

Objectives

- Optimalization of medium and long term infrastructure development with a goal of making the most with Eritrea's geographical, natural and social assets
- Identify investment projects in the sector of land, maritime, aviation, railway and pipline of the main networks
- Improve regional service providers's facilitation, co-ordination and harmonizatation with neigbouring Djibouti, Ethiopia, Somalia, Sudan, Saudia, Yemen and beyond
- Revitalize the energy and minerals diplomacy of Eritrea and Japan to enhance and create favourable environment for direct investments and strategic partnerships at political, local, national, regional and international levels

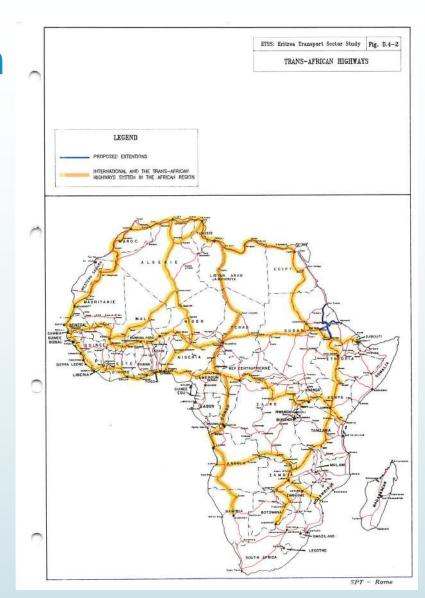
National Economy Pillars

- Hard working and resilient people
- Agricaulture
- Fisheries
- Industry
- Tourism
- Mining
- Construction

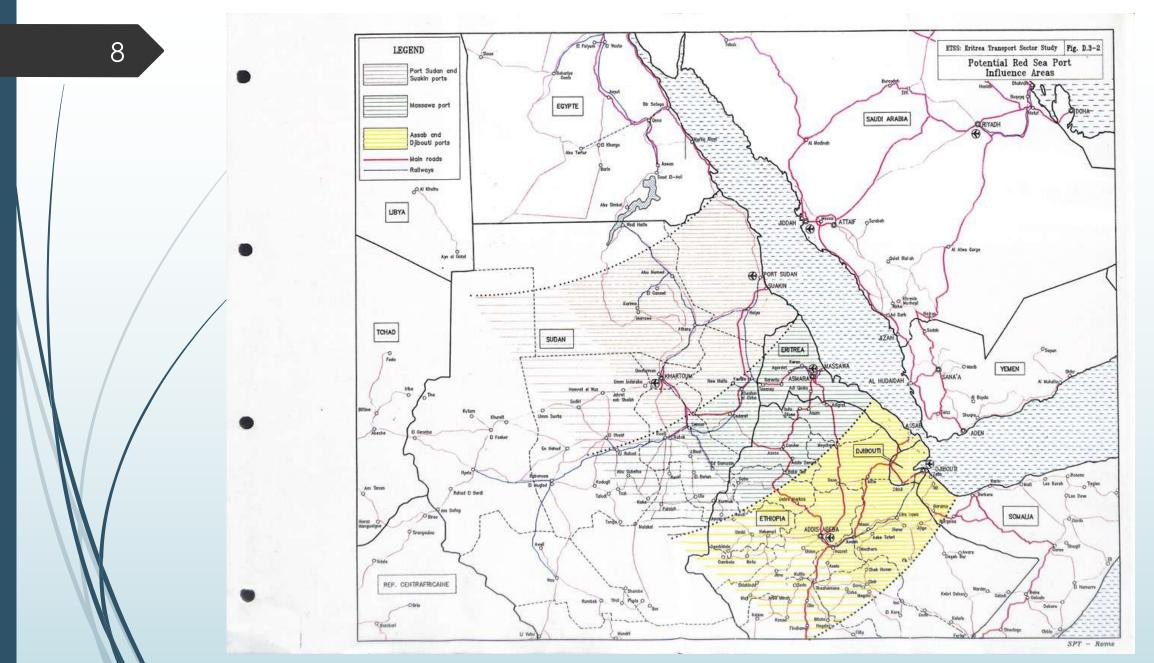
NB. Please see attachment very carefully for detailed information

Trans African Trade Corridors and Eritrea's Proposed Extention & Connectivity Demand In Blue:

- Country coastline: 3300 kms
 - Mainland coastline: 1350 kms
 - Islands coastline: 1950 kms
- >/Islands and islets: 354
- Country area: 124,000 kms
- > Territorial waters area: 55,000 square kms
- Exclusive Economic Zone (EEZ) 120,000 square kms
- Watersheds linked with the coast: 44,000 square kms
 - Source ECMIB GIS Unit 2007

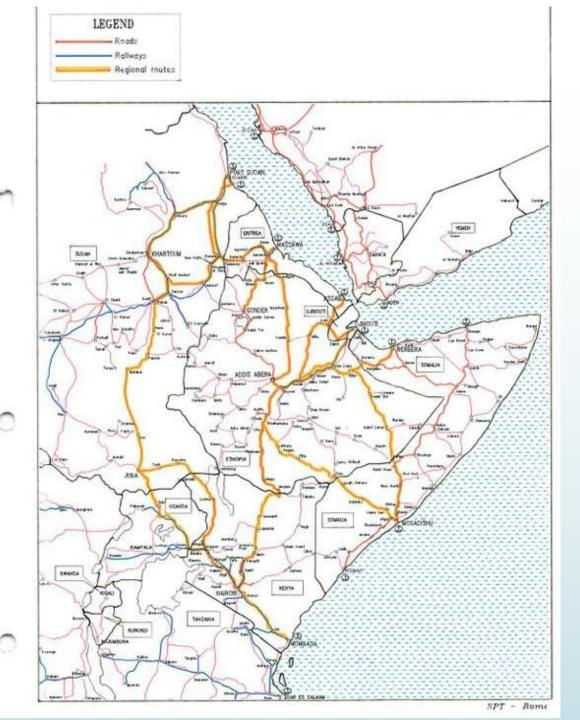


Potential Red Sea Port Influence Areas

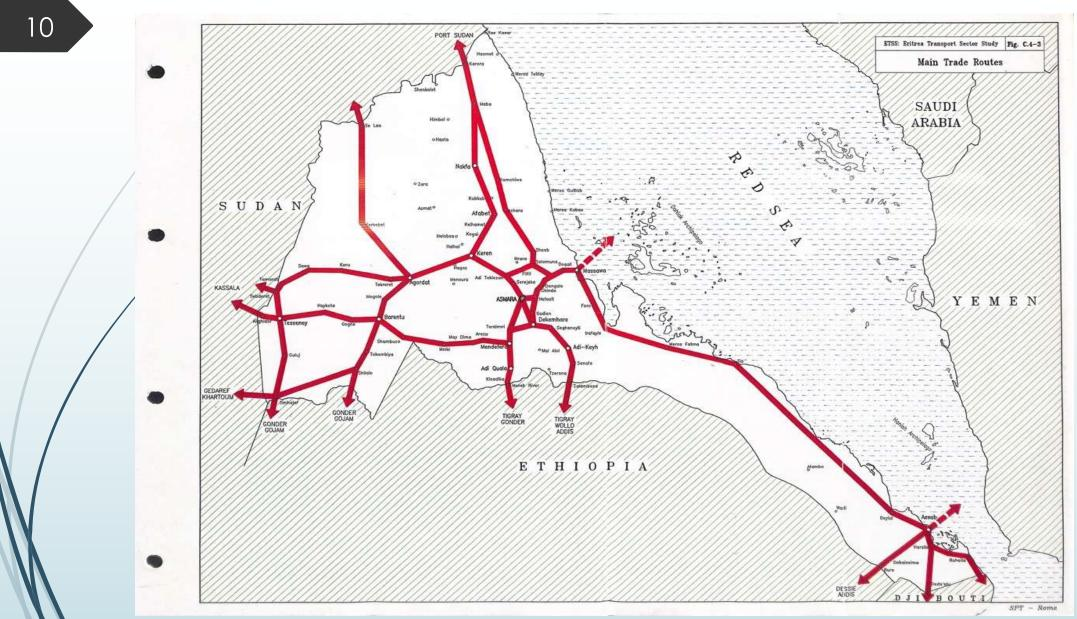


Regional Routes

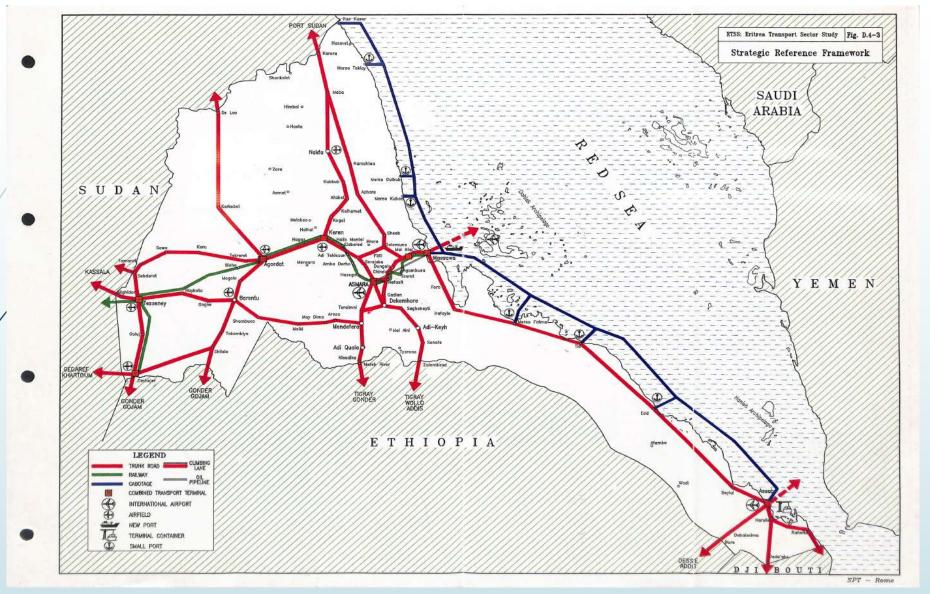




Main Trade Routes



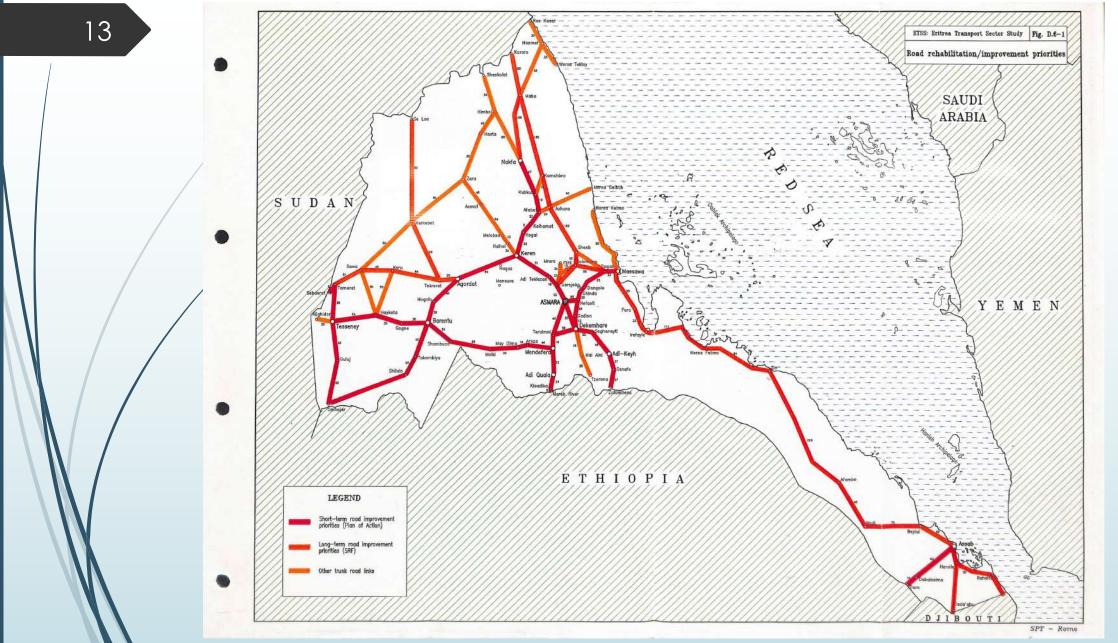
Strategic Reference Framework



In numbers

- Two main harbours
- 7 fishing ports
- 3 International airports
- 13 airfields
- About 6000km of roads
- Out of use railway (306kms) built in 1930

Road rehabilitation/improvement priorities



- Ministry of Transport and Communications
- Ministry of Public Works
- Ministry of Local Government
- Ministry of Finance and National Development
- Eritrean Telecommunications Service
- ► Eritrean Electric Corporation
- Eritrean National Minerals Corrporation
- Eritrean National Petroleum Corporation
- Eritrean Economic Free Zones Authority
- Eritrean Railways
- Bus Companies
- Eritrean Shipping Lines
- Eritrean Airlines

etc

Eritrea's strategic advantages

Eritrea's coast is along the Europe-Asia main trade route and infront of the rich Arabian peninsula with huge related potential of fisheries, tourism and inhabited by people traditionally active and ingenious, animated with open culture and openess to international culture and religions.

Japan shall open an Embassy in Asmara Eritrea on January 2022. This is expected to enhance and develop the economic diplomacy between both countries.

Conclusion

- Hard and soft infrastructure investment is a prerequisite for economic growth
- Has important links with all other sectors of the economy
- Infrastructure should be addressed at regional level
- Harmonization of investment in infrastructure i.e. at regional, national, local, rural level in railways, seaports, airports, piplines and cabbleways is key to Djibouti, Eritrea, Ethiopia, Sudan, South Sudan, Saudi Arabia, Yemen and beyond
- Quality infrastructure investment by Japan can definetly contribute significantly into leapfroging of Eritrea and the region
- I have attached here for JAIDA members information and reference use the Socio Economic Study of Eritrea conducted in 1997
- Let me also take this opportunity to invite all JAIDA members to visit Eritrea and check for themselves investment opportunities in the country

Contact Points:

Ministry of Finance and National Development, Asmara

Address: P.O. Box 1386 Asmara

Contact Person: Solomon Tecle

Tel. No.: +291-1-124964

Fax. No.: +291-1-126422

E-mail: <u>delinaso@gmail.com</u>

Embassy of the State of Eritrea, Tokyo

ST Building 4F, 4-7-4 Shirokanedai, Minato-ku, Tokyo Japan

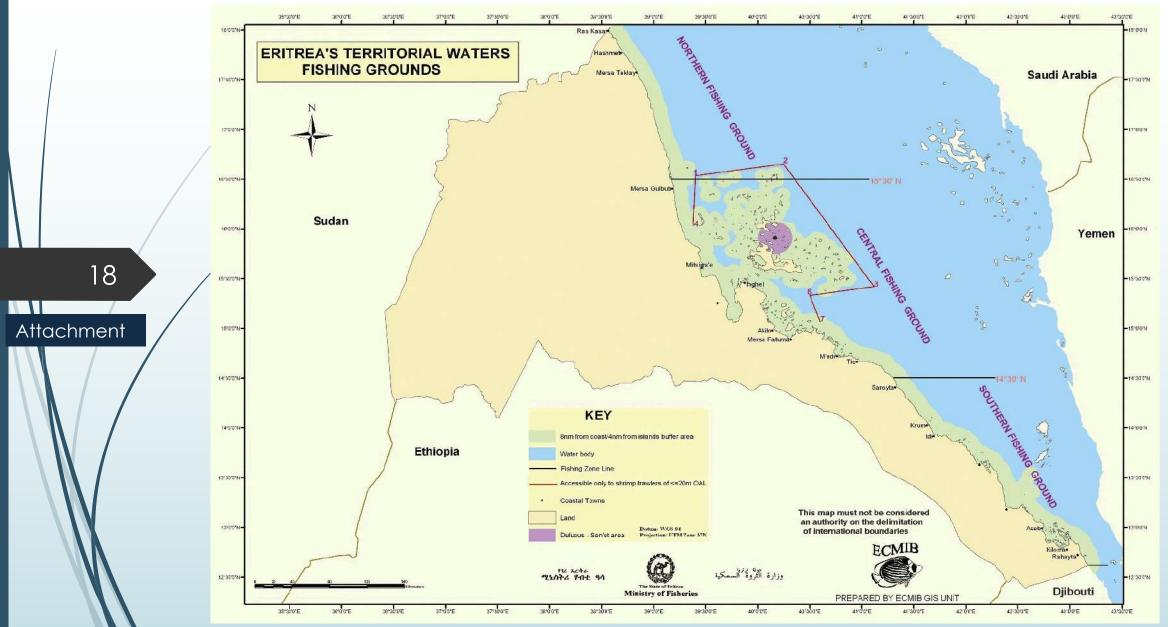
Tel: +81-3-5791-1815

Fax: +81-3-5791-1816

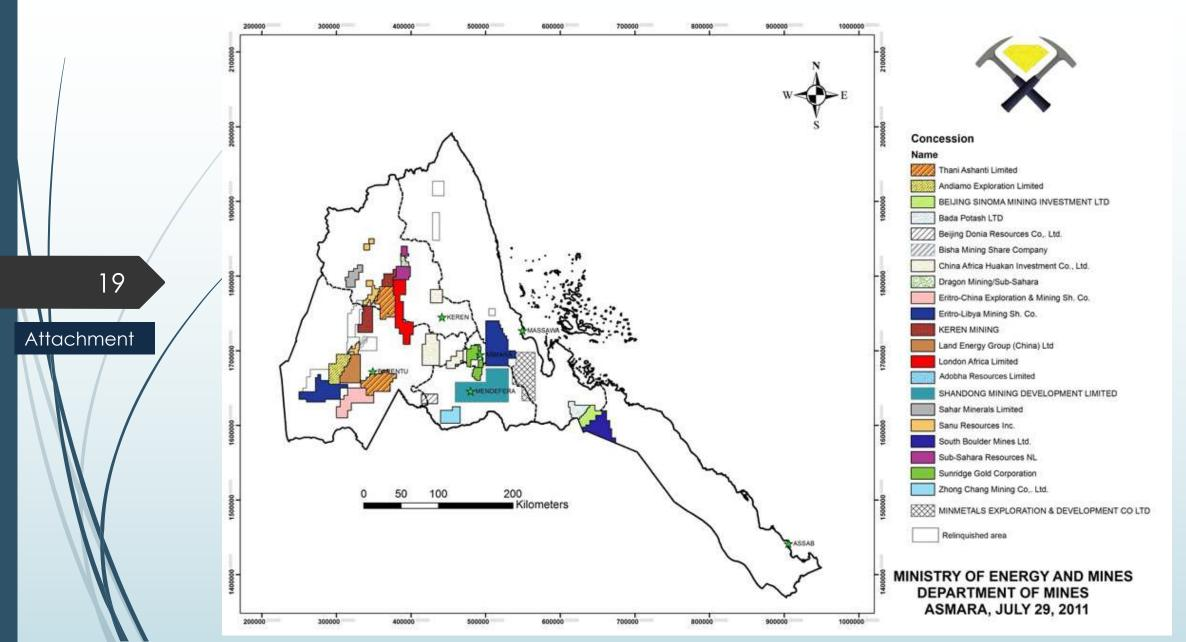
E-mail: info@eritreaembassy-japan.org

URL: http://www.eritreaembassy-japan.org

Eritrea's Territorial Waters Fishing Grounds



Mineral Concession of Eritrea

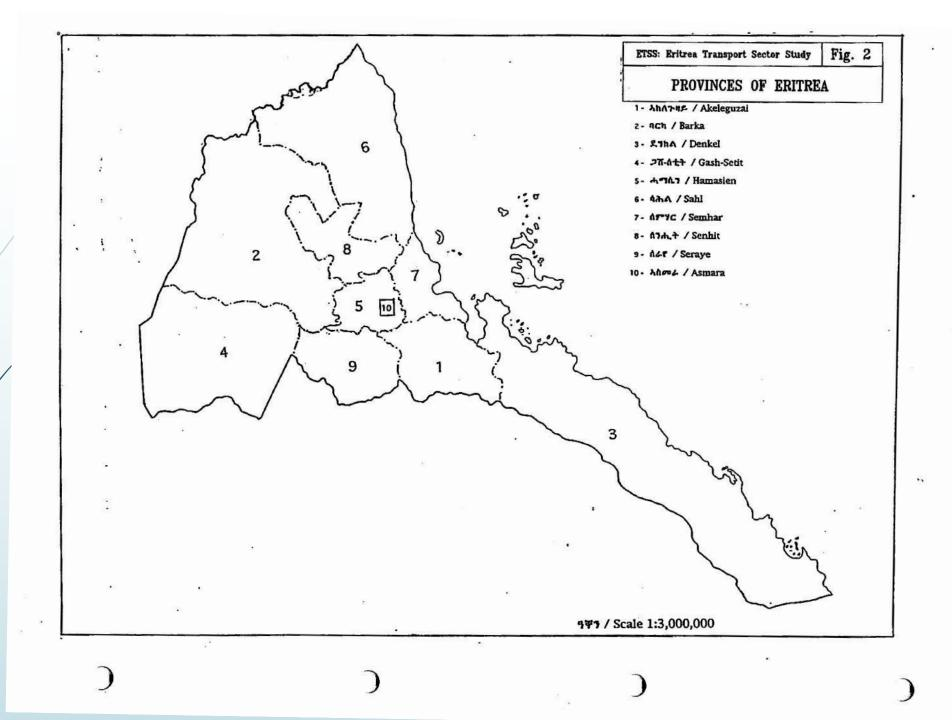


ERITREAN TRANSPORT SECTOR STUDY (ETSS)

TERRITORIAL SOCIO-ECONOMIC STUDY OF ERITREA

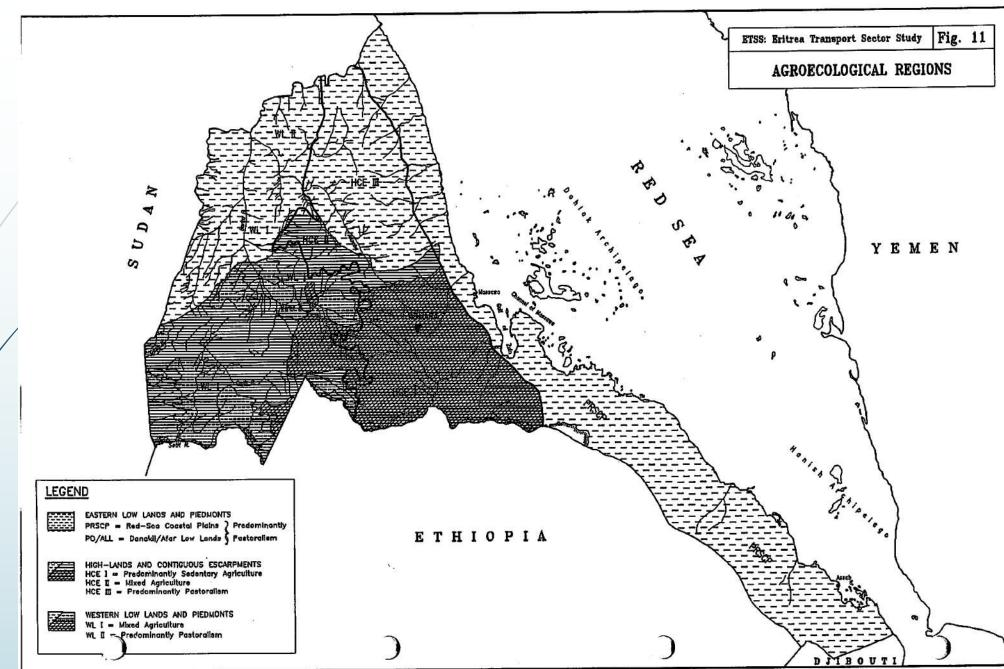
BY WUDASSIE YOHANNES (Ph.D) Fax: 291-1-127993 / 122288 Tel. 291-1-122288 P.O.Box: 3430

Asmara February 1997

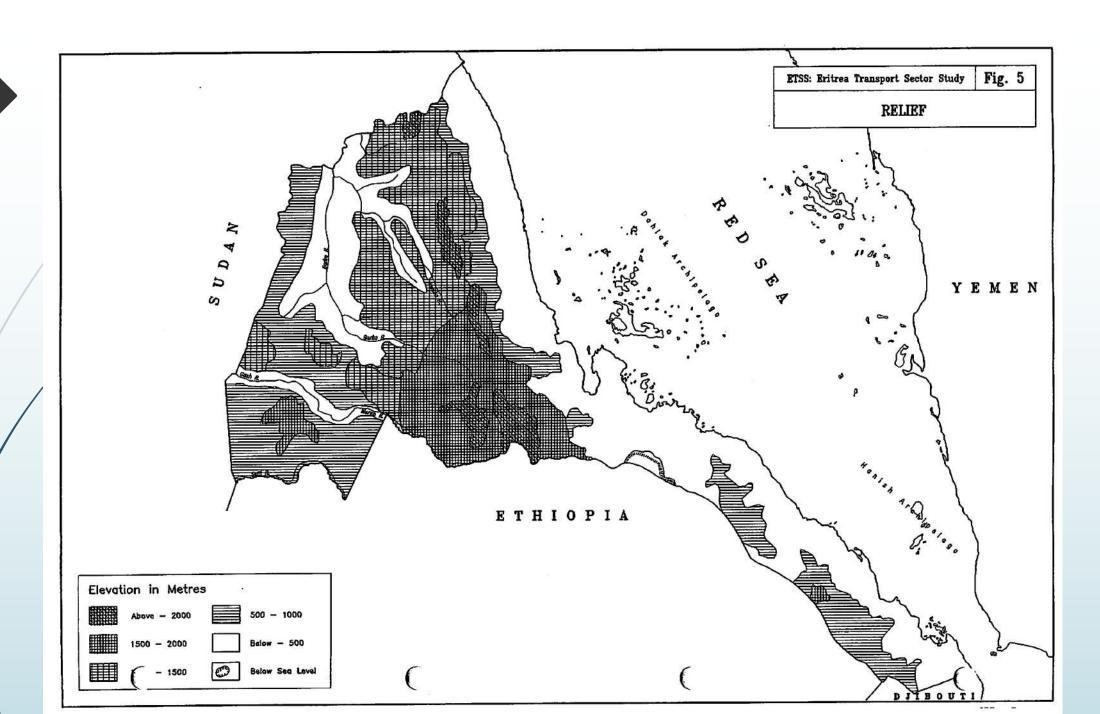


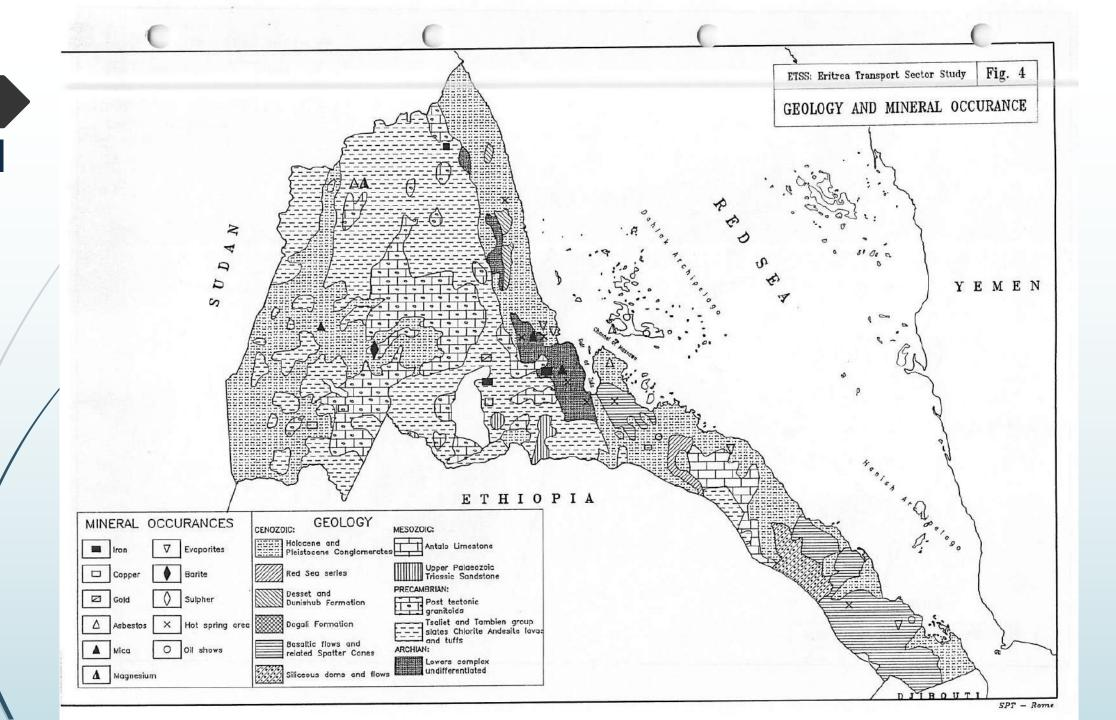
	ORIGIN	DESTINATIONS	TOT. F	OP.	POTENTIAL
1	Asmara	41	500	· -	100000
2	Mendefera	19	200	- (10000
3	Dekemare	13	200) –	1600
4	Keren	9	200) –	25000
5	Teseney	7	200) –	5000
6	Adi Keih	6	200) -	10000
7	Barentu	4	300) –	15000
8	Agordat	3 3 3	75	· –	3000
9	Adi Quala	3	200) -	3500
10	Segheneiti	3	600	- (1600
11	Dbarwa	2	3000) –	16000
12	Ghinda	2	1050	- (14000
13	Senafe	2	200	- (500
14	Massawa	11	200000	<	2000

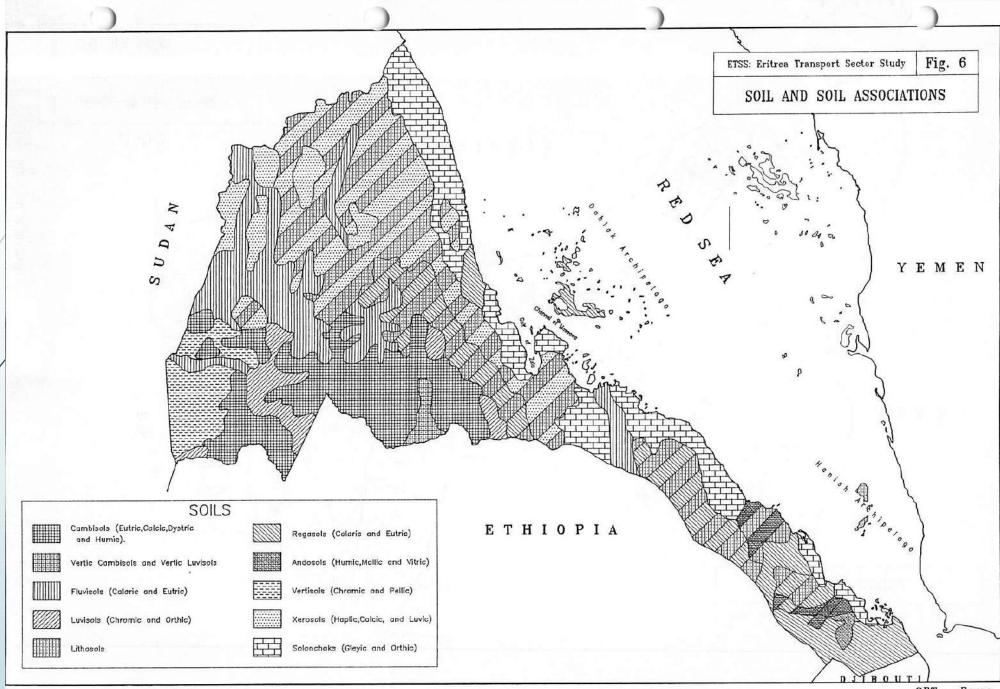
ETSS: Eritrea Transport Sector Study Route Density
Public Transport Service Net-Work SAUDI ARABIA YEMEN



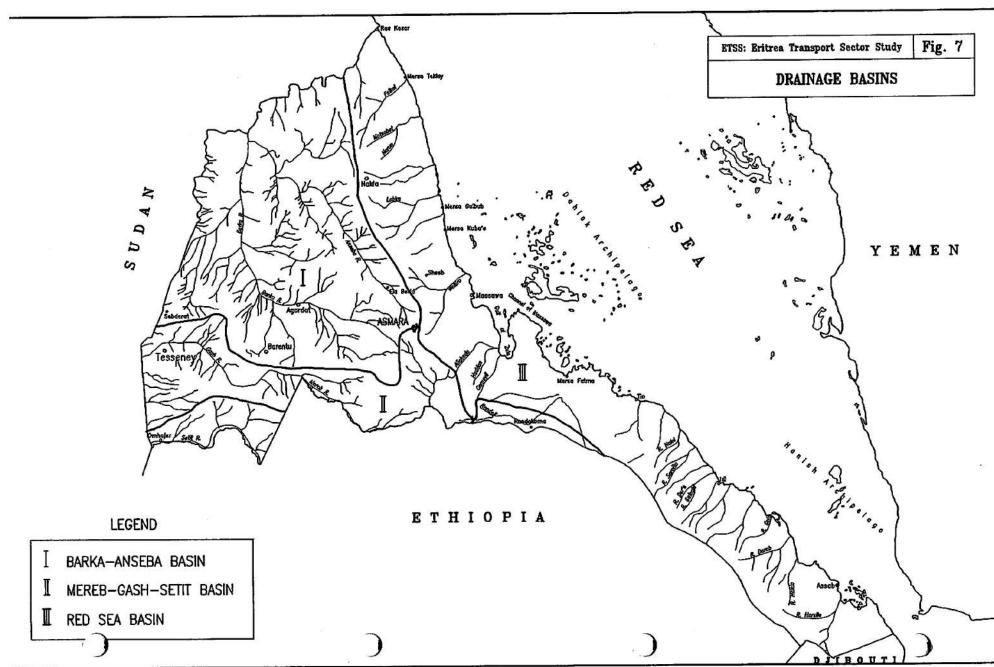
SPT - Rome



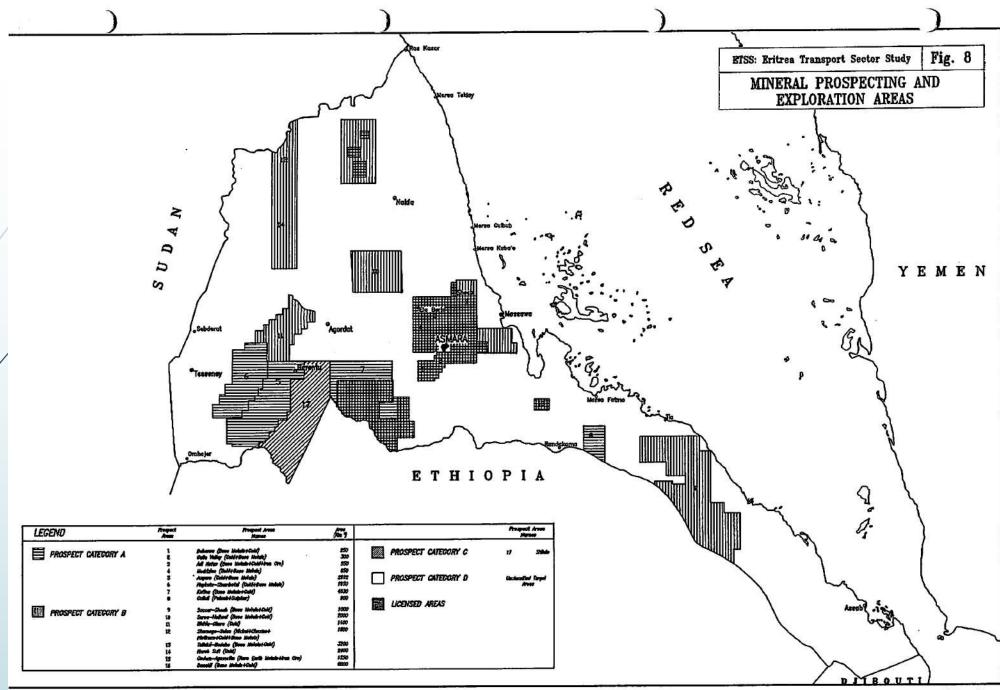




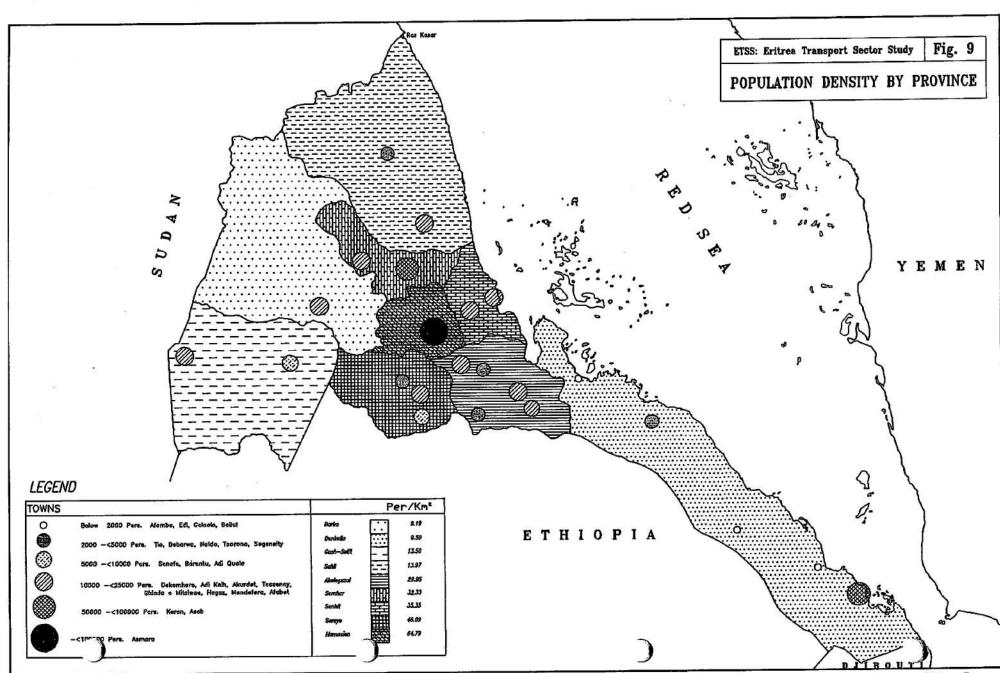
SPT - Rome



SPT - Rome



Attachment



SPT - Rome

